

Sounding Rockets, Balloons, and ELVs: a look at Wallops Mission Graphics and working for NASA

Shannon Bull September 20, 2018





- Overview of WFF and GSFC
- Current Mission Graphics System
- Range Data Display System (RDDS) goals
- Simulation and Display
- Common Display System
- Graphics for ASPIRE III launch
- The future of RDDS
- Opportunities at NASA

Wallops Flight Facility: Overview




- WFF is the only NASA owned and operated launch range
- Operated under Goddard Space Flight Center
- Flight assets:
 - Research Aircraft
 - Unmanned Aerial Systems
 - > High-altitude Balloons
 - Suborbital rockets
 - Orbital rockets (ELVs)



Wallops Flight Facility: History

- Established 1945 under National Advisory Committee for Aeronautics (NACA)
- NASA established in 1958
- Explorer IX first launch from Wallops to successfully achieve orbit (1961)
- Lunar Atmosphere and Dust Environment Explorer (LADEE) launched 2013

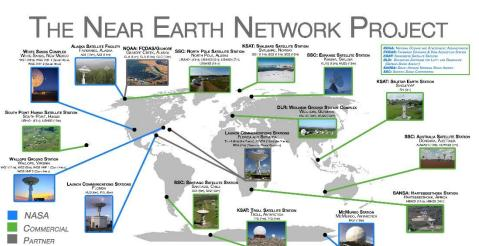


Wallops Flight Facility: Missions

- Sounding rockets (NSRP)
- Scientific Balloons

NASA

- Research Aircraft
- Range and Mission Management
- Near Earth Network





Goddard Space Flight Center Locations





Wallops Flight Facility (Wallops Island, VA)



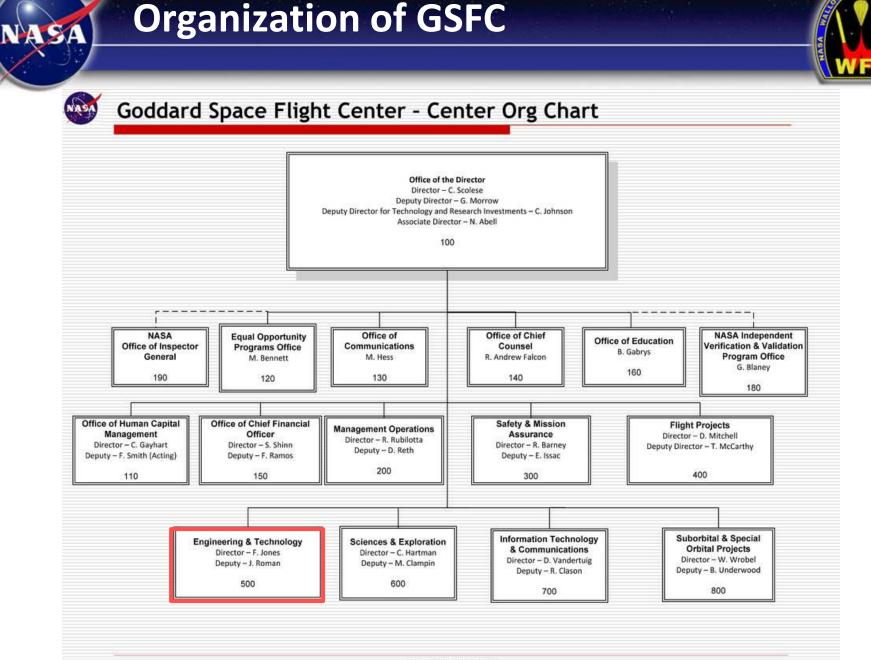
Goddard Institute for Space Studies (New York, NY)



Goddard Space Flight Center (Greenbelt, MD)



Independent Verification and Validation (Fairmont, WV)



Engineering Technology Directorate



• Business Management: Code 501

ASA

- Mechanical Systems Division (540's)
- Instrument Systems and Technology Division (550's)
- Electrical Engineering Division (560's)
- Software Engineering Division (580's)

Wallops System Software Engineering Branch (589)

• Mission Engineering and System Analysis Division (590's)







- Overview of WFF and GSFC
- Current Mission Graphics System
- Range Data Display System (RDDS) goals
- Simulation and Display
- Common Display System
- Graphics for ASPIRE III launch
- The future of RDDS
- Opportunities at NASA



- Primarily used by Range Safety Officers
- Provides visual representation of incoming radar and telemetry data
- Used to identify the location, health, and current status of rockets post launch



Current Mission Graphics System



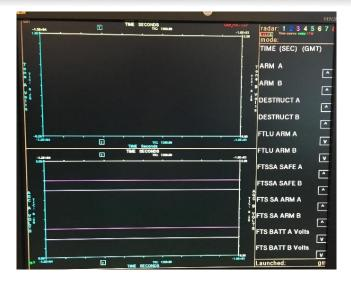


NASA

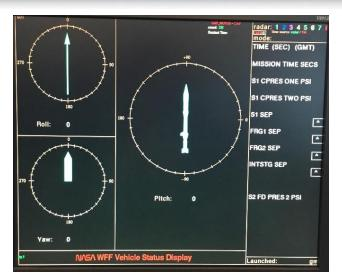


Current Mission Graphics System





NASA











- Overview of WFF and GSFC
- Current Mission Graphics System
- Range Data Display System (RDDS) goals
- Simulation and Display
- Common Display System
- Graphics for ASPIRE III launch
- The future of RDDS
- Opportunities at NASA

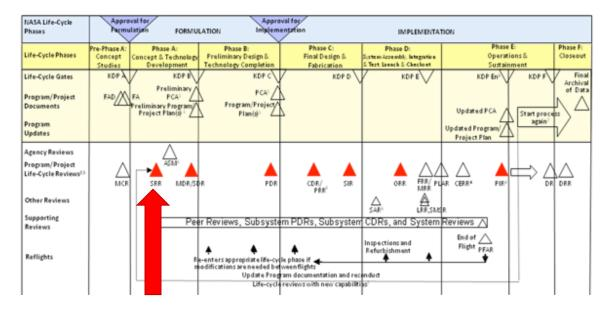


- The Wallops Flight Facility Range and Mission Management Office (RMMO) is in need of a replacement for the current Mission Graphics systems in the Range Control Center (RCC).
 - Current system is over 20 years old
 - Hardware deemed obsolete
 - This project has been selected as the number two risk for the range
- The Range Data Display System (RDDS) will provide the Wallops Range with a **new and improved graphics system** to monitor mission status and **enhance situational awareness**.





- Deemed Class B: Safety Critical project
- Multiple systems must merge for one cohesive delivery
- Strict project timeline
- Must meet the needs and preferences of each RSO
- Graphics subsystem alone has over 80 Requirements



RDDS Preliminary Trade Studies

- "Determine how various Government off the Shelf (GOTS) products meet RDDS graphics requirements"
- Why GOTS?

- Trusted
- Inexpensive
- Reliable





- Overview of WFF and GSFC
- Current Mission Graphics System
- Range Data Display System (RDDS) goals
- Simulation and Display
- Common Display System
- Graphics for ASPIRE III launch
- The future of RDDS
- Opportunities at NASA

Simulation and Display: SIMDIS

- Developed by Naval Research Lab
- Multiple DOD users for situational awareness
 - White sands missile range
 - Naval Undersea Warfare Center
 - Pacific Missile Range Facility
- Available for Windows and Linux OS
- Easily configurable

ASA

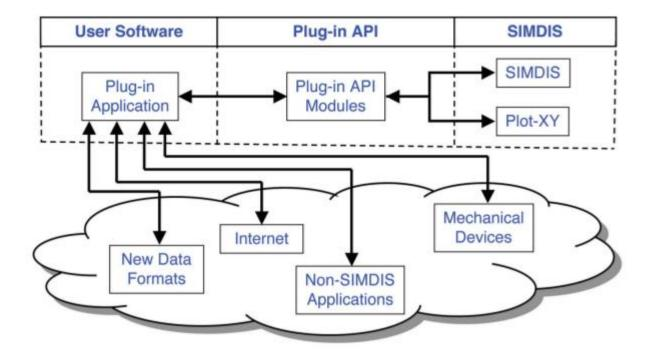
• Meets 17 mission graphics Requirements



SIMDIS

NASA



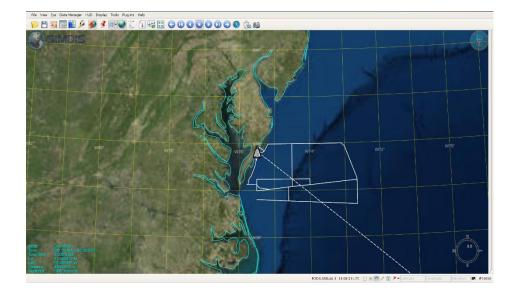


Integration of external data sources with SIMDIS through the plug-in API:





- Qt UI to provide configuration of user's display
- Programs to generate scenarios, trajectories, and overlays in SIMDIS's preferred format
- New view files, overlays, and scenarios to model previous launches from WFF









- Overview of WFF and GSFC
- Current Mission Graphics System
- Range Data Display System (RDDS) goals
- Simulation and Display
- Common Display System
- Graphics for ASPIRE III launch
- The future of RDDS
- Opportunities at NASA

Common Display System

- Developed by Naval Air Warfare Center
- Multiple DOD users for situational awareness
 - Surface Combat Systems Center
 - ➢ Reagan Test Range

- > Alaska Aerospace Complex
- Available for Windows OS
- Ability to record and playback data
- Meets 35 graphics requirements



Common Display System



Additional Pros:

✓ Configurable

ASA

- Many existing plugins to format data
- Extensive documentation and available SDK

Drawbacks:

- × Plugins are only supported using MS Visual Studio 2010
- × No common help desk





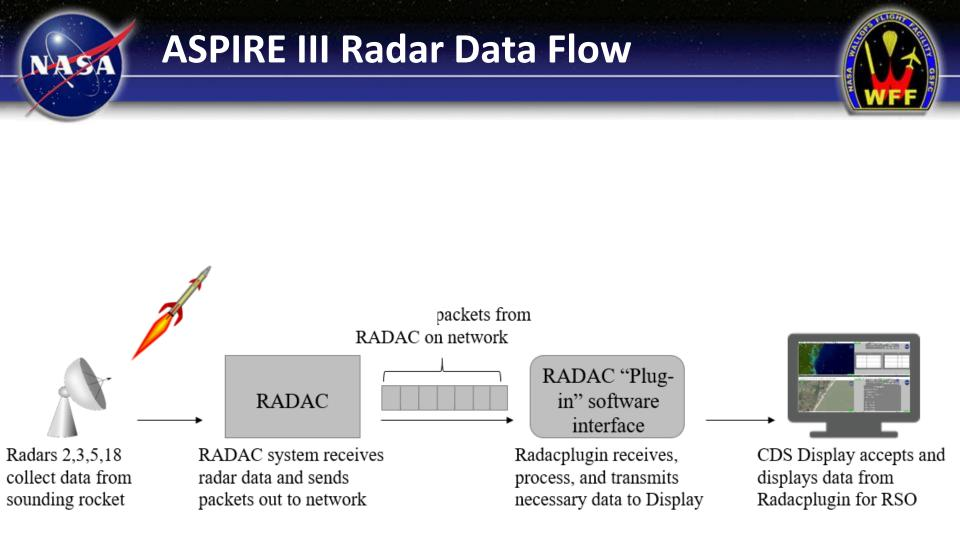
- Overview of WFF and GSFC
- Current Mission Graphics System
- Range Data Display System (RDDS) goals
- Simulation and Display
- Common Display System
- Graphics for ASPIRE III launch
- The future of RDDS
- Opportunities at NASA



- Advanced Supersonic Parachute Inflation Research Experiment
- Parachute test for future MARS missions
- Low-density, supersonic environment
- Original Launch Date: July 31st
- Actual Launch Date: September 7th







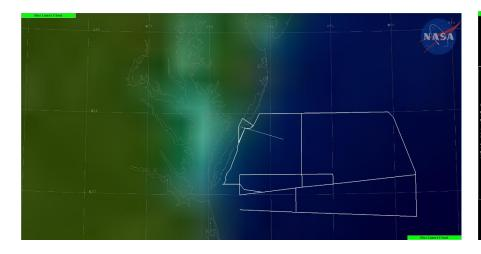
RADAC Plugin Interface

- Written using Microsoft Visual Studio 2010
- Utilize socket programming to receive packets of data from RADAC
- Determine the "best" radar source

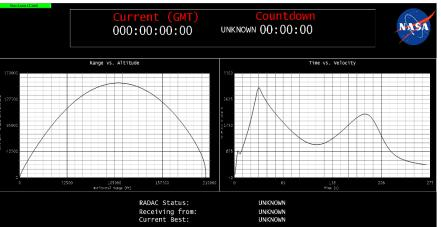
- Parse up radar packets to pull out the measurements from the current "best"
- Interface with the CDS Display application to transmit data which will allow user to view measurements in real time

CDS configuration for ASPIRE III





NASA



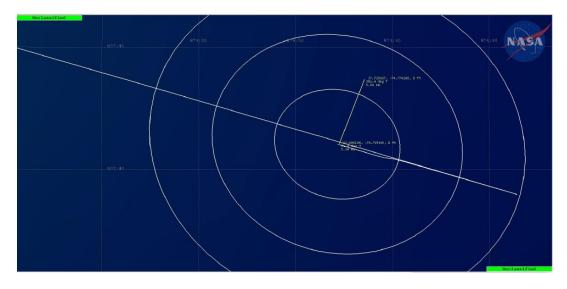
	NASA	Current (GMT) Co	0:00:00
101 (L. 101 (J. 101 (J	#74.55	Alphanumerics Velocity (ft/s) Altitude (ft) Horizontal Range (ft) Apogee (ft)	: UNKNOWN UNKNOWN UNKNOWN
	RojaniTjed	PP Latitude PP Longitude IIP Latitude IIP Longitude	





GIS Imagery provided Surface Combat Systems Center





Ability to measure geographic distances in real time

New Features (cont'd)



✓ Improved RADAC status indicators

- Dynamic rotation and transition of trajectories, hazard zones, and other overlays
- ✓ Ability to plot multiple nominal trajectories at once
- ✓ Auto pan to keep target centered
- ✓ Increased user interface capabilities
- ✓ Additional displays to supplement alphanumeric text





- Overview of WFF and GSFC
- Current Mission Graphics System
- Range Data Display System (RDDS) goals
- Simulation and Display
- Common Display System
- Graphics for ASPIRE III launch
- The future of RDDS
- Opportunities at NASA

Future of RDDS



- Completed Software Requirements Review
- Begin official trade studies

- Configure CDS for the upcoming Antares launch
 - Better showcase of capabilities per RSO's needs
 - > New plugins for each radar source
 - VTARS telemetry data being received
 - More displays necessary to display pertinent and safety critical data coming from radar and telemetry







ROCKSAT sounding rocket launch in July

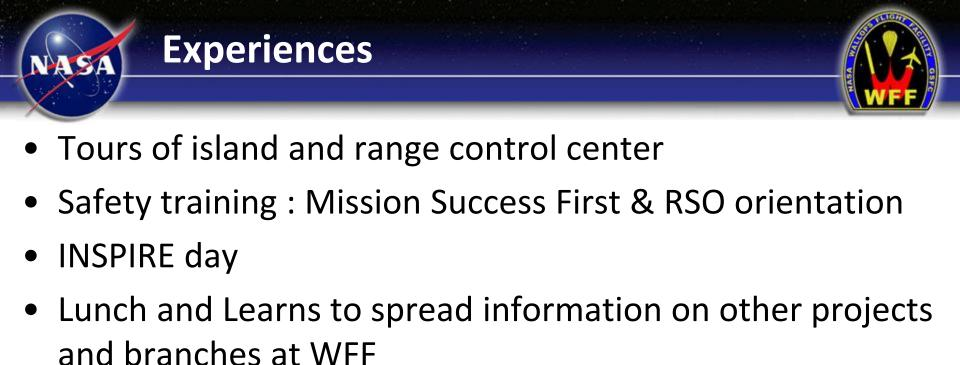
Experiences

ASA





Thunderbirds air show









- Overview of WFF and GSFC
- Current Mission Graphics System
- Range Data Display System (RDDS) goals
- Simulation and Display
- Common Display System
- Graphics for ASPIRE III launch
- The future of RDDS
- Opportunities at NASA

Other projects in code 589

- Boat and plane surveillance systems
- Range Data Acquisition Computer (RADAC)
- Web and mobile platform applications
 - "What's up at Wallops"
 - Other internally used web and mobile apps
- Independent test team
- Mission Planning Lab



Why Wallops?

- Variety of other codes to cover different interests
 - ➢ Safety (803)
 - Electrical (569)
 - Mechanical (548)
 - ≻ IT (780)

- Witness live rocket launches
- Prime location
 - Under an hour from Salisbury's campus
 - Benefits of working on an island







- NASA Pathways Co-op program
 - Undergraduate
 - Graduate
- Summer and semester Internships
- *Recent Graduate Hiring



*All computer science majors need to meet AST requirements to work as a "Computer Engineer" for Goddard Space Flight Center.



Special thanks to Jeff Dorman, RDDS project team, and the code 589 family



Contact me: sbull1@gulls.salisbury.edu